### JEE Journal of Ecological Engineering

Journal of Ecological Engineering 2022, 23(7), 276–283 https://doi.org/10.12911/22998993/150027 ISSN 2299–8993, License CC-BY 4.0 Received: 2022.04.07 Accepted: 2022.05.16 Published: 2022.06.01

# Application of AHP-GIS Model to Assess the Ecological Suitability of *Codonopsis javanica* in Kon Plong District, Kon Tum Province, Viet Nam

Chu Luong Tri<sup>1</sup>, Tran Anh Tuan<sup>2</sup>, Truong Ngoc Kiem<sup>2\*</sup>

- <sup>1</sup> Faculty of Environment, Ha Long University, 258 Bach Dang street, Uong Bi City, Quang Ninh Province, Viet Nam
- <sup>2</sup> Department of Ecology, University of Science, Vietnam National University, Hanoi, 334 Nguyen Trai Str., Thanh Xuan district, Ha Noi City, Viet Nam
- \* Corresponding author's e-mail: kiemtn@vnu.edu.vn

#### ABSTRACT

The Kon Plong district is located in the northeast area of the Kon Tum province, where ethnic people, such as Xo Dang and Hre, are dominant. With the portion of the poor families accounting for more than 50% of the total households, the improvement in the livelihood of ethnic is an emergency. Among the approaches to enhance the economical situation in the mountainous area like Kon Plong, the sustainable utilization of natural resources to produce valuable products is a possibility. The Codonopsis javanica (Blume) Hook.f. & Thomson (native name in the Vietnamese language is Dang Sam) is a precious medicinal plant with many benefits in pharmacological uses for human health. In nature, C. javanica is favorably distributed in the template climate and high mountain area. On the basis of the multi-criteria analysis using AHP (Analytic Hierarchy Process) integrated GIS, the influence of climate factors and soil features in the Kon Plong district on the growth of C. javanica was evaluated. Using AHP evaluation, the four classes of adaptation thresholds (very suitable, suitable, less suitable and not suitable) between the C. javanica growth and climate or soil factors were determined and expressed in weight values. These adaptation values (weight values) were then exported to ecological adaptation maps using the GIS mapping system. The results showed that the most suitable area (called S1 and S2) for the cultivation of C. javanica could be an area of 77 ha, accounting for 55.8% of the study area. The area with high adaptability (S1) for growing C. javanica is mainly located in the Mang Den town and Mang But commune (the south area of the Kon Plong district). These study findings suggested that the growth of C. javanica is suitable in several places in Kon Plong and the production process of C. javanica probably promotes the exploitation of sustainable utilization of local medical plant biomass in the study area.

Keywords: Codonopsis javanica, AHP - GIS, ecological adaptation, Kon Plong.

#### **INTRODUCTION**

*Codonopsis javanica* (Blume) Hook.f. is a Vietnamese traditional medical plant that belongs to the *Campanulaceae* family. It was documented that *C. javanica* is naturally distributed in the range of 900–2200 m sea level in the template and sub-tropical regions, including China, Korea, Japan, Myanmar, India, Laos and Vietnam (Hong, 2015; Li et al., 2004). Previous studies confirmed that natural compounds in the extracts from the root of *Codonopsises* have significant effect on attenuating hyperinsulinemia and lipid peroxidation

in fructose-fed insulin-resistant rats (Phan et al., 2020; Zhang et al., 2020). With the high consumption in the local market as the traditional medicine, the natural distribution of *C. javanica* has been sharply declining, which causes the reduction of the *C. javanica* production yield.Kon Plong is a mountainous district of the Kon Tum province, where ethnic people such as Xo Dang and Hre are dominant. With the portion of the poor families accounting for more than 50% of the total households, the improvement in the livelihood of ethnic people in Kon Plong is an emergency (To et al., 2017). Among the approaches to enhance the

Aiming to evaluate the ecological adaptation of *C. javanica* in artificial farming in Kon Plong to improve the quantity and quality of *C. javanica* production, this study was established using the multi-criteria analysis using AHP and GIS to predict the compatibility between the growth of *C. javanica* and the meteorological factors, soil properties and land use status in the studied area.

#### MATERIALS AND METHOD

#### Studied area

Kon Plong is a mountainous region in the Central Highland of Vietnam with 80% of the total area of 137.1 ha is higher than 1000 m above sea level. The geographical location of Kon Plong was simulated as shown in Figure 1.

### Soil properties, land use/land cover status and meteorological data

These data were collected from the statical yearbook (2000–2019) of Vietnam (GSO, 2019). Besides, the data from hydrometeorological stations (12 loci) around the studied area was also referred to.

#### Determination of ecological suitability of *C. javanica* in the studied area with the assistance from AHP

There are nine factors of soil properties, land use/land cover and meteorology that were

used to evaluate the ecological suitability of *C. javanica*. The AHP (Saaty, 1988) approach was applied to determine the relative weight and priority between positive factors that affect the growth of *C. javanica*.

#### Integration of AHP results and GIS modeling to export the ecological suitability map of *C. javanica* in the studied area

The ArcGIS (version 10.0) model was employed to describe the layer maps of nine factors that affect the growth of *C. javanica*. The kriging tool was used in ArcGIS to estimate the spatial distribution of 12 loci meteorological data in the studied area. Finally, using the raster calculator tool in ArcGIS, the combination of these layer maps with the relative weight from AHP results was overlayed to export the ecological suitability map for *C. javanica* in the studied area.

#### **RESULTS AND DISCUSSION**

## Characteristics of climate, soil properties and land use/land cover status in Kon Plong

Kon Plong was targeted in this study due to the annual temperature range of 18.7–24.9°C (Fig. 2a) as well as the native distribution of various Vietnamese herbs, such as ginseng, ganoderma and other unidentified biomass that are used by ethnic people as traditional medicine (Nguyen et al., 2016). In this area, the average annual rainfall is around 1780–2200 mm (Fig. 2b) with the rain season starting from August to February (Fig. 2e). The humidity level is around 82.6–87.0% with the highest data from August to October and the lowest number in

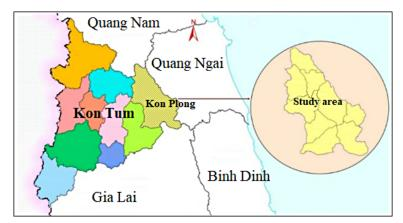
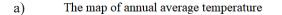
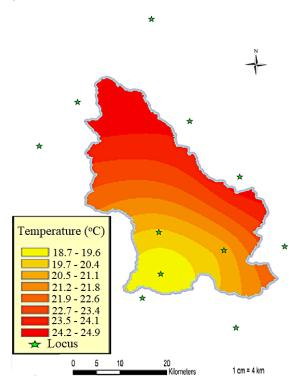
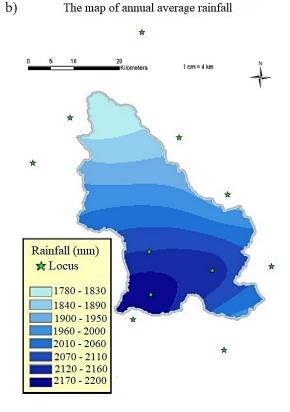
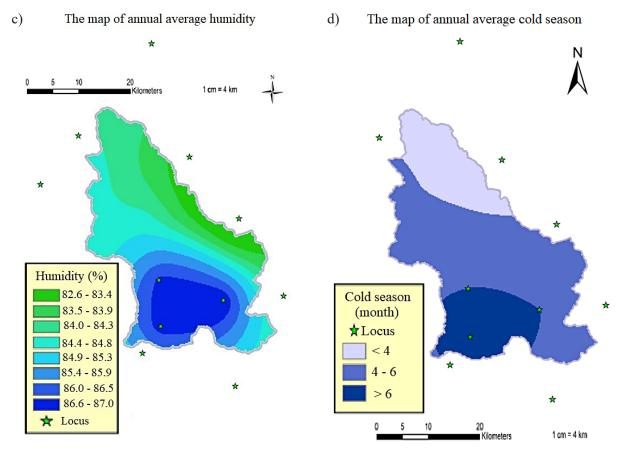


Figure 1. The stimulation of the studied area









**Figure 2.** The simulated maps of meteorological conditions in the studied area: a) annual average temperature; b) annual average rainfall; c) annual average humidity; d) annual average cold season; e) annual average dry season

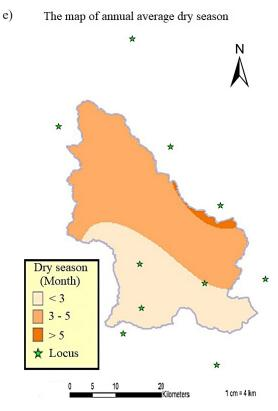


Figure 2e. Cont. The simulated maps of meteorological conditions in the studied area: d) annual average cold season; e) annual average dry season

March and April (Fig. 2c). In general, the tropical monsoon climate in the Kon Plong highland is a suitable condition for temperate crops and other medicinal plants that prefer growing in the range of 18–20°C with high humidity and require the dry season (Fig. 2d) for rooting formation.

The soil type in the studied area was classified into four main types, including ferralsol, gleysol, fluvisol and acrisol (Fig. 3a). Besides, the thickness of the soil layer (> 30 cm) also was analyzed in Fig. 3b. The slope of the land surface (Fig. 3c) and the land use/land cover in Kon Plong (Fig. 3d) were examined.

### Evaluation of the ecological suitable level of *C. javanica* in the studied area

In nature, *Codonopsis* prefers growing under the shade of trees in high mountain area (Gao et al., 2018). Under the cultivation conditions, the suitability of nine factors (Fig. 2–3) for the growth of this vital herb was analyzed into four classes (high suitability, suitability, low suitability and unsuitability) as Table 1.

The positive factors above were paired, compared to each other and the weight number that

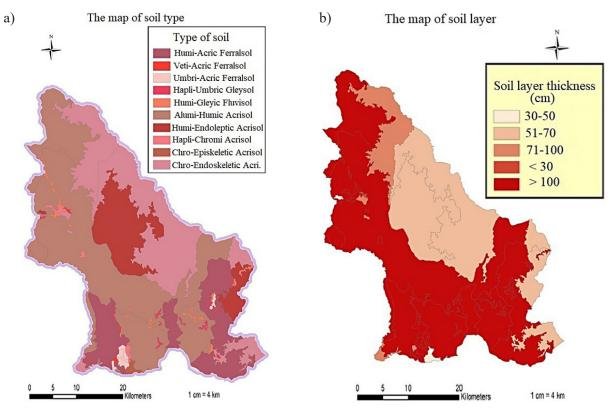


Figure 3. The simulated map of soil and land use in the studied area: a) soil type; b) soil layer; c) land surface slope; d) land use/land cover

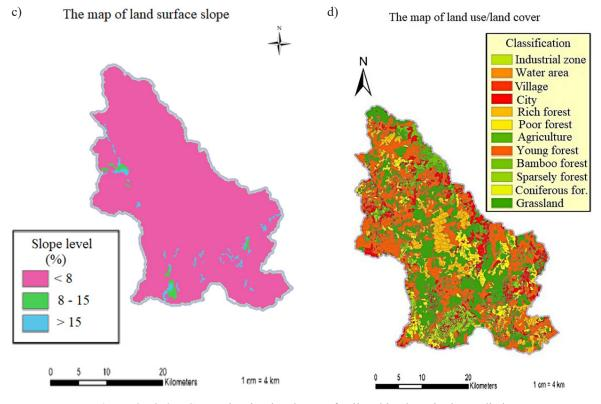


Figure 3c & 3d. Cont. The simulated map of soil and land use in the studied area: a) soil type; b) soil layer; c) land surface slope; d) land use/land cover

affects the growth of *C. javanica* was calculated by following AHP (Table 2). The previous studies confirmed that AHP is a powerful approach to evaluating the ecological vulnerability (Wu & Tang, 2022) or estimating the ecological adaptation of important bioresources under climate change (Zhang et al., 2021) and also to determine the potential suitability of valuable plants in the designed area (Ersan & Başayiğit, 2022). In this study, the AHP method was expected to predict the priority factor that affects *C. javanica* among nine selected criteria.

With the CR index being 0.042 for all positive factors, the calculated weights were considered reliable (Saaty, 1987). The AHP results decided that annual average temperature is the most effective to the ecological suitability of *C. javanica* (26.7%) and followed by annual average rainfall (18.2%) and type of soil (17.6%).

### Integration of AHP and GIS to construct the ecological suitability map

Even *C. javanica* is a valuable herb, however, the study about the evaluation of farming conditions for this plant in Vietnam is still limited. Aiming to promote the cultivation in Kon Plong, in this study,

the combination of ArcGIS software and the AHP weight of positive factors (Table 2) was performed using the raster calculator tool to construct the overlayed ecological suitability map (Fig. 4).

The suitability map indicated the high suitable area (S1) is 11.6 ha, accounting for 8.4% of the studied area. This S1 area is mostly distributed in the south of Kon Plong where the soils are acrisols with an annual temperature around 18.5–20.5°C and rainfall higher than 2100 mm per year.

In addition, the suitable area (S2) portion is 65.4 ha, equivalent to 47.4% of the studied area. The S2 area is indicated from the northeast to the south of Kon Plong. The less suitable area (S3) is 20.8 ha (15.1% of the total studied area). The S3 is randomly distributed in Kon Plong and several areas are interspersed between S1 and S2. The limiting ecological factors in the S3 area are the type of soil (fluvisols, gleysols) and high annual average temperature (>23°C).

Finally, the unsuitable area (N, 40.2 ha) corresponds to around 29.1% of Kon Plong where the land was used for cities and villages. Besides, the place with the soil type ferralsols and/or soil thickness less than 30 cm was indicated as unsuitable for the growth of *C. javanica*. With the total number of S1 and S2 being 55.8% of the

Factors	Values	Measures	Suitable level					
			High suitability	Suitability	Low suitability	Un-suitability		
			S1	S2	S3	N		
Annual average temperature	<20		+					
	20-23	°C		+				
	>23	Ũ			+			
Annual average rainfall	<1800				+			
	1800–2000	Mass		+				
	2000–2200	Mm	+					
	>2200			+				
Annual average humidity	<84				+			
	84–86	%	+					
	>86			+				
The length of cold season	<4				+			
	4–6	Month/ year	+					
	>6	your		+				
The length of dry season	<3		+					
	3–5	Month/ year		+				
	>5	your			+			
Type of soil	Hapli-Chromi Acrisols Chromi-Endo Skeletic Acrisols		+					
	The other of Acrisols	Soil		+				
	Ferralsols					+		
	Fluvisols, Gleysols				+			
Thickness of soil layer	<30					+		
	30–70	cm			+			
	70–100	CIII		+				
	>100		+					
Slope of soil	<8		+					
	8–25	Degree		+				
	>25				+			
Status of land use	Rich, medium forest		+					
	Poor and other forest	امتعا		+				
	Land for agri, industry	Land			+			
	Cities, villages, the other					+		

Table 1. The classification of ecological suitability of C. javanica with cultivation conditions in Kon Plong

Kon Plong district area, the growth of *C. javanica* is promising, based on the study on climate, soil properties and land use/land cover status.

#### CONCLUSIONS

*C. javanica* is a valuable herb in Vietnam with many applications in traditional medical treatment. On the basis of the ecological characteristics, the study has predicted four classes of the suitability of *C. javanica* in Kon Plong

(including high suitability - S1, suitability - S2, low suitability - S3, and unsuitability - N) with nine factors (soil properties, land use/land cover status as well as meteorology).

The AHP approach was used to evaluate the weight ratio among nine criteria that effects the growth of *C. javanica*. The AHP outcome concluded that annual average temperature has the greatest effect on the growth of *C. javanica*. With the integration of AHP results and ArcGIS modeling, the suitability map for *C. javanica* growth in the study area was exported. The

Factors	1	2	3	4	5	6	7	8	9
1	1.000	2.000	3.000	5.000	5.000	2.000	3.000	7.000	6.000
2	0.500	1.000	3.000	4.000	4.000	1.000	2.000	6.000	5.000
3	0.333	0.333	1.000	1.000	0.500	0.333	0.500	5.000	4.000
4	0.200	0.250	1.000	1.000	2.000	0.333	0.500	4.000	3.000
5	0.200	0.250	2.000	0.500	1.000	0.250	0.333	3.000	2.000
6	0.500	1.000	3.000	3.000	4.000	1.000	2.000	6.000	5.000
7	0.333	0.500	2.000	2.000	3.000	0.500	1.000	5.000	4.000
8	0.143	0.167	0.200	0.250	0.333	0.167	0.200	1.000	2.000
9	0.167	0.200	0.250	0.333	0.500	0.200	0.250	0.500	1.000
Weight (Total = 1.000)	0.267	0.182	0.075	0.07	0.059	0.176	0.114	0.028	0.028

**Table 2.** The results of the Analytic Hierarchy Process for the positive factors that affect the growth of *C*. *javanica* in Kon Plong

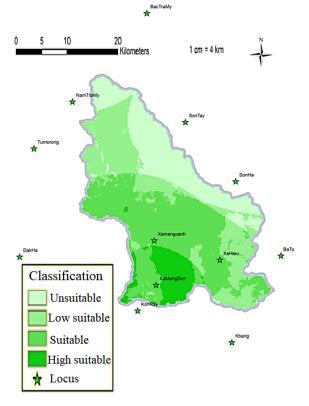


Figure 4. The simulated map of ecological suitability of *C. javanica* in Kon Plong district, Kon Tum Province, Viet Nam

total area that is suitable for the cultivation of *C. javanica* (S1 and S2) is 77.0 ha, counting for 55.8% of the study area. These areas are mostly located in the south of the Kon Plong district. The findings of the study are expected to be used as a reference for the planning of mountainous economic development in Kon Plong, especially pursuing the ecological economics strategy for local ethnic people.

#### Acknowledgments

The authors sincerely thank Dr. Pham Thanh Huyen, a professor at the National Institutes of Medicinal Materials of Vietnam for her support during the research. Besides, the study also would like to thank for the received great help from local people in the Kon Plong district during the field trip.

#### REFERENCES

- Ersan, R., Başayiğit, L. 2022. Ecological modelling of potential Isparta Rosa areas (Rosa damascena Mill.). Industrial Crops and Products, 176, 114427.
- Gao, S.-M., Liu, J.-S., Wang, M., Cao, T.-T., Qi, Y.-D., Zhang, B.-G., Sun, X.-B., Liu, H.-T., Xiao, P.-G. 2018. Traditional uses, phytochemistry, pharmacology and toxicology of Codonopsis: A review. Journal of Ethnopharmacology, 219, 50–70.
- Grebner, D.L., Bettinger, P., Siry, J.P. 2013. Forestry and natural resource management careers. in: Introduction to Forestry and Natural Resources, (Eds.) D.L. Grebner, P. Bettinger, J.P. Siry, Academic Press. San Diego, 427–443.
- 4. GSO. 2019. The Statistical Yearbook of Viet Nam
- Hong, D.-Y. 2015. Taxonomic revision of codonopsis and allied genera. in: A monograph of codonopsis and allied genera (Campanulaceae), (Ed.) D.-Y. Hong, Academic Press. Oxford, 61–225.
- Li, W.L., Zheng, H.C., Bukuru, J., De Kimpe, N. 2004. Natural medicines used in the traditional Chinese medical system for therapy of diabetes mellitus. J Ethnopharmacol, 92(1), 1–21.
- Muralikrishna, I.V., Manickam, V. 2017. Chapter three - Natural resource management and biodiversity conservation. in: Environmental Management, (Eds.) I.V. Muralikrishna, V. Manickam,

Butterworth-Heinemann, 23–35.

- Nguyen, L.T., Kaptchuk, T.J., Davis, R.B., Nguyen, G., Pham, V., Tringale, S.M., Loh, Y.L., Gardiner, P. 2016. The use of traditional Vietnamese medicine among Vietnamese immigrants attending an urban community health center in the United States. Journal of alternative and complementary medicine, 22(2), 145–153.
- Phan, N.H.T., Thuan, N.T.D., Hien, N.T.T., Huyen, P.V., Duyen, N.H.H., Hanh, T.T.H., Cuong, N.X., Quang, T.H., Nam, N.H., Minh, C.V. 2020. Codojavanosides A–C, three new sesquiterpenoid glycosides from the roots of Codonopsis javanica. Phytochemistry Letters, 40, 166–170.
- 10. Saaty, R.W. 1987. The analytic hierarchy process what it is and how it is used. Mathematical Modelling, 9(3), 161–176.
- Saaty, T.L. 1988. What is the analytic hierarchy process? in: Mathematical models for decision support. Springer, 109–121.

- To, P., Dressler, W., Mahanty, S. 2017. REDD+ for Red Books? Negotiating rights to land and livelihoods through carbon governance in the Central Highlands of Vietnam. Geoforum, 81, 163–173.
- 13. Wu, X., Tang, S. 2022. Comprehensive evaluation of ecological vulnerability based on the AHP-CV method and SOM model: A case study of Badong County, China. Ecological Indicators, 137, 108758.
- Zhang, S., Liu, X., Li, R., Wang, X., Cheng, J., Yang, Q., Kong, H. 2021. AHP-GIS and MaxEnt for delineation of potential distribution of Arabica coffee plantation under future climate in Yunnan, China. Ecological Indicators, 132, 108339.
- 15. Zhang, Z.-B., Ip, S.-P., Cho, W.C., Hu, Z., Huang, Y.-F., Luo, D.-D., Xian, Y.-F., Lin, Z.-X. 2020. Evaluation of the effects of androgenic Chinese herbal medicines on androgen receptors and tumor growth in experimental prostate cancer models. Journal of Ethnopharmacology, 260, 113058.